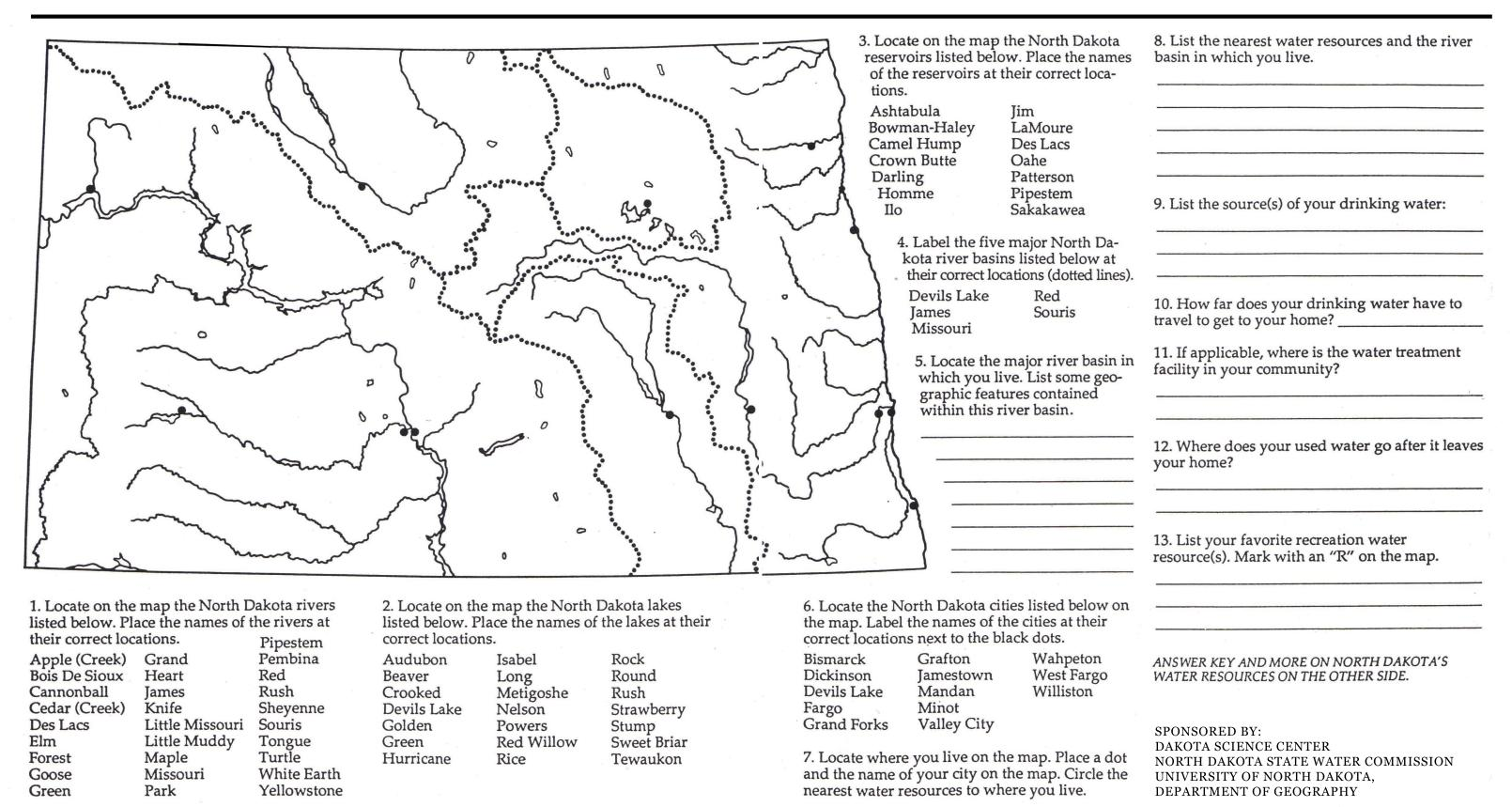
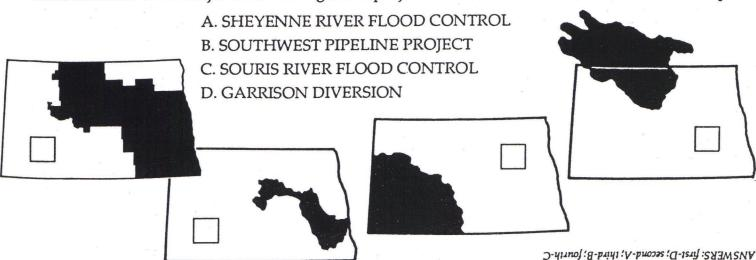
WATER: IT MATTERS



NORTH DAKOTA WATER RESOURCE TRIVIA QUIZ 1. What is the largest river in North Dakota? 2. _____ and _____ are the two major drainage basins in North Dakota. 3. _____ percent of the total combined annual flow of all rivers in North Dakota flow through the Missouri River. 4. _____ is the largest closed drainage basin in North Dakota. 5. The ______ River begins in Wahpeton, North Dakota. 6. ______ is the largest natural lake in North Dakota. 7. _____ is the largest reservoir in North Dakota. 8. The Missouri River drains percent of the State's total area. 9. The Missouri River is comprised of _____ major subbasins. 10. Most of North Dakota's ______ are prairie potholes or sloughs. 11. The _____ River flows south is a atributary of the Mississippi River. 12. _____ percent of the North Dakota population rely on surface water for water supply. 13. _____ percent of the North Dakota population rely on ground water for water supply. 14. _____ percent of the 367 incorporated communities rely on ground water for water supply. 15. The _____ River flows north to Lake Winnipeg. 16. ______ is the major surface water user in North Dakota. 17. ______ is the major ground water user in North Dakota. 18. _____ inches in the northwest to _____ inches in the east and southeast is the annual mean precipitation in North Dakota. 19. What 2 rivers enter North Dakota from Canada? ____ 20. President Thomas Jefferson instructed Lewis and Clark to follow which river? NORTH DAKOTA RIVER BASIN TRIVIA QUIZ 1. The ______ Basin has the greatest drainage area, number of reservoirs, and irrigated acres in North Dakota. Basin has the least drainage area and number of irrigated acres and reservoirs. 2. The _____ Basin has as its main tributary the Des Lacs River. Basin contains the longest river in North Dakota. Basin uses ground water as the resource for all municipal and rural water systems. Basin drains portions of Saskatchewan, Montana, North Dakota, and Manitoba. 7. The Basin utilizes surface water as 96 percent of the total water use. Basin utilizes ground water as 86 percent of the total water use. 8. The Basin has the Jamestown Reservoir as its largest. 9. The _____ Basin presents the greatest flooding threat to agricultural and urban areas. 10. The

NORTH DAKOTA WATER MANAGEMENT PROJECTS

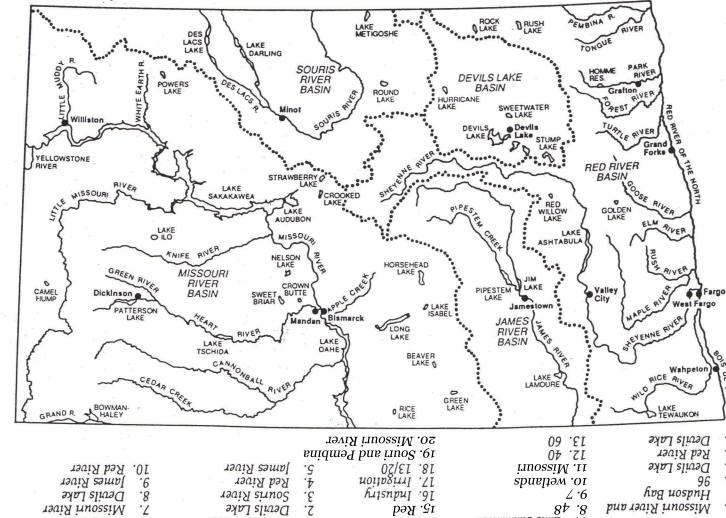
Place the letter of the major water management projects listed below with its correct location map:



ANSWERS TO QUESTIONS 1-4 and 6 FROM OTHER SIDE:

6. Souris River 7. Missouri River

NORTH DAKOTA RIVER BASIN TRIVIA QUIZ



15. Red

1. Missouri River

7. Lake Sakakawea 8. 48

NORTH DAKOTA WATER RESOURCE TRIVIA QUIZ

2. Missouri River and

1. Missouri River

YNSMEKS